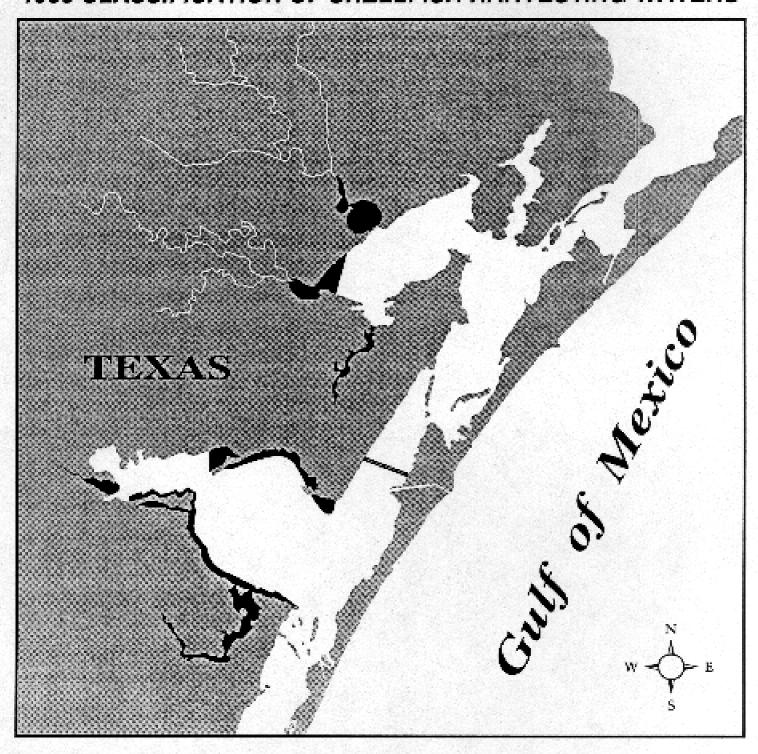
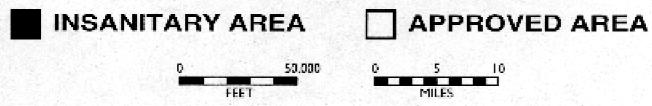
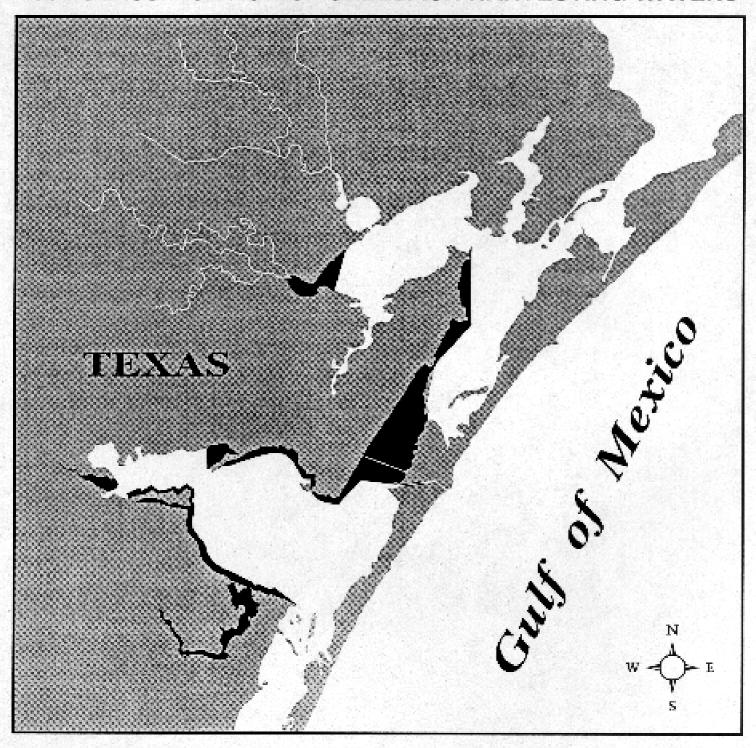
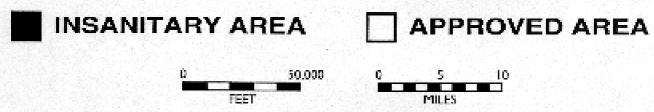
APPENDIX A

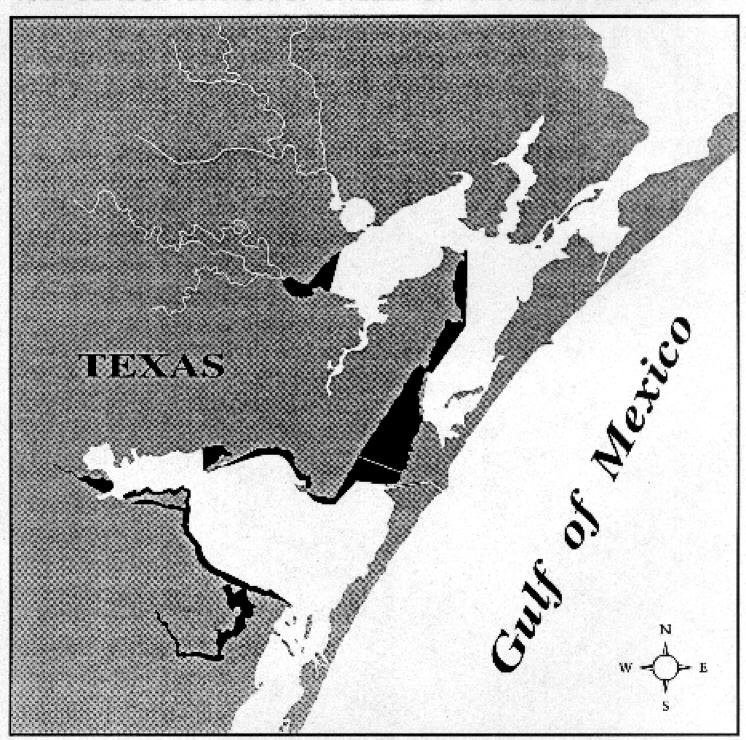
TEXAS DEPARTMENT OF HEALTH CLASSIFICATION MAPS OF SHELLFISH HARVESTING WATERS



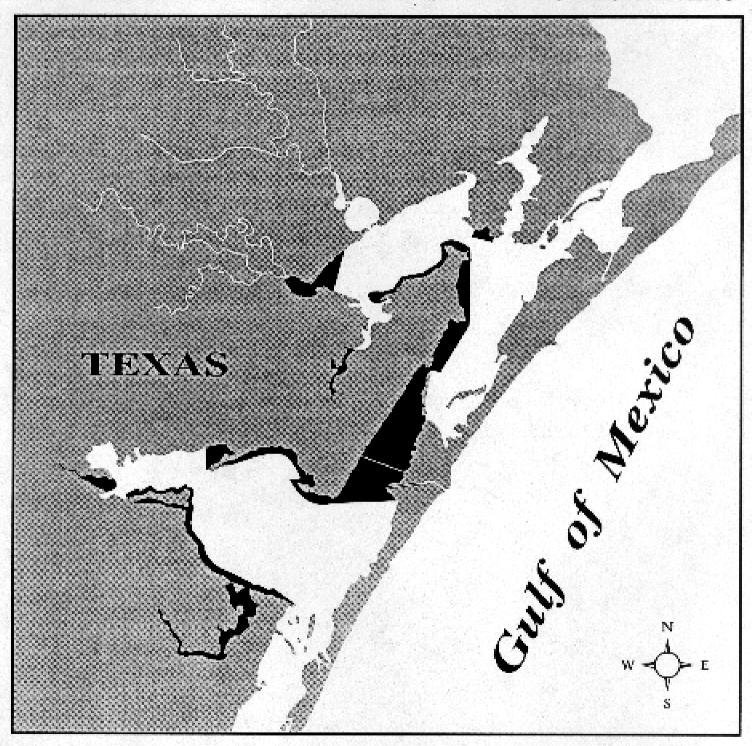




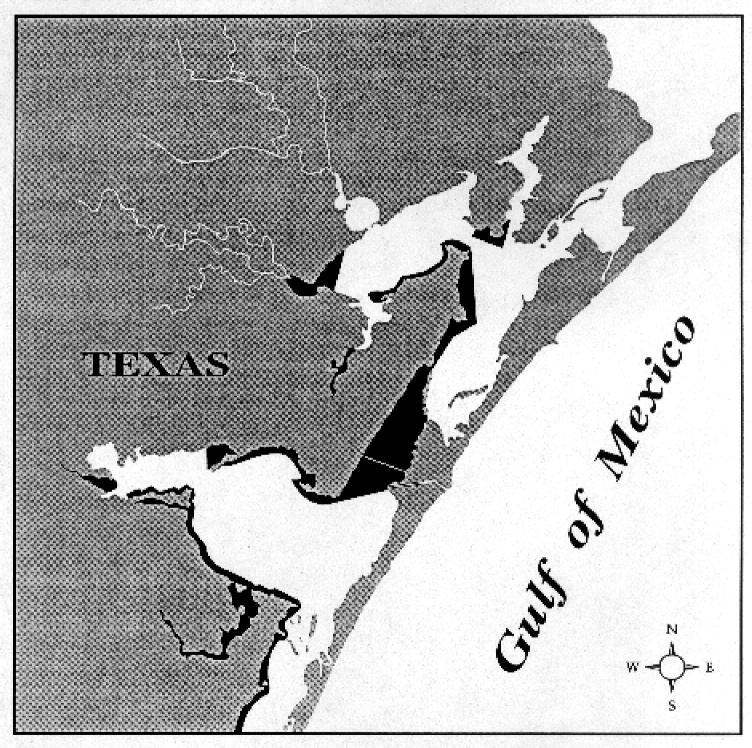




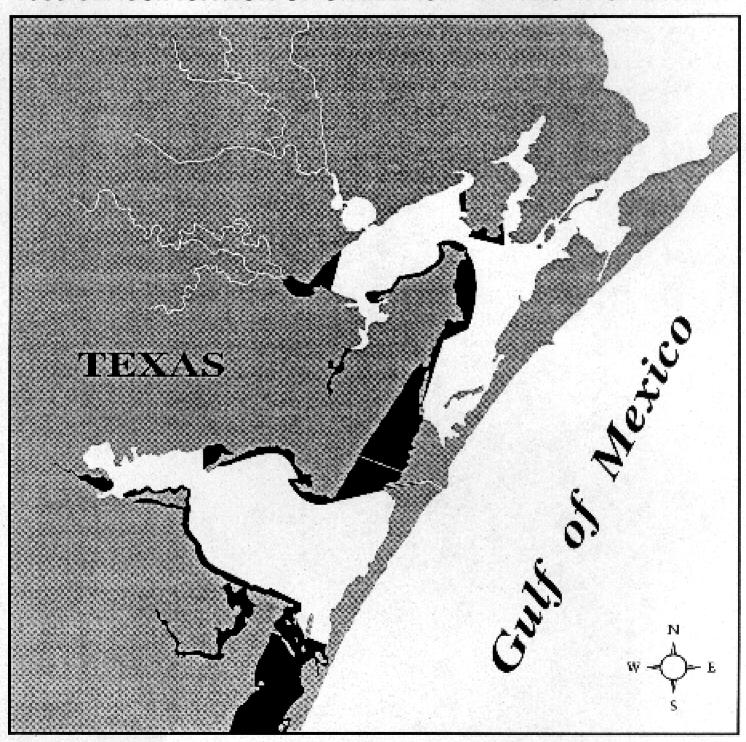
POLLUTED AREA S0,000 FEET APPROVED AREA MILES



POLLUTED AREA O 50.000 FEET MILES APPROVED AREA MILES



POLLUTED AREA O 50,000 O 5 10 HILES



POLLUTED AREA APPROVED AREA 50,000 FEET MILES

